WHITNEY ROAD CORRIDOR PLAN

Laramie County Commissioners October 6, 2020













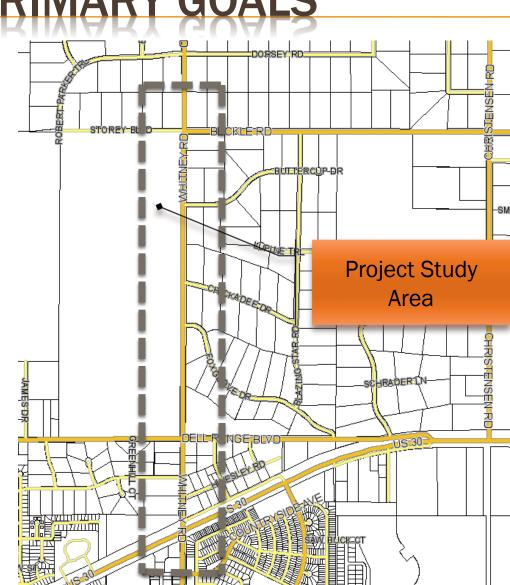
STUDY AREA AND PRIMARY GOALS

× Limits

- Northern Limit Storey Blvd./ Beckle Road
- + Southern Limit U.S. 30

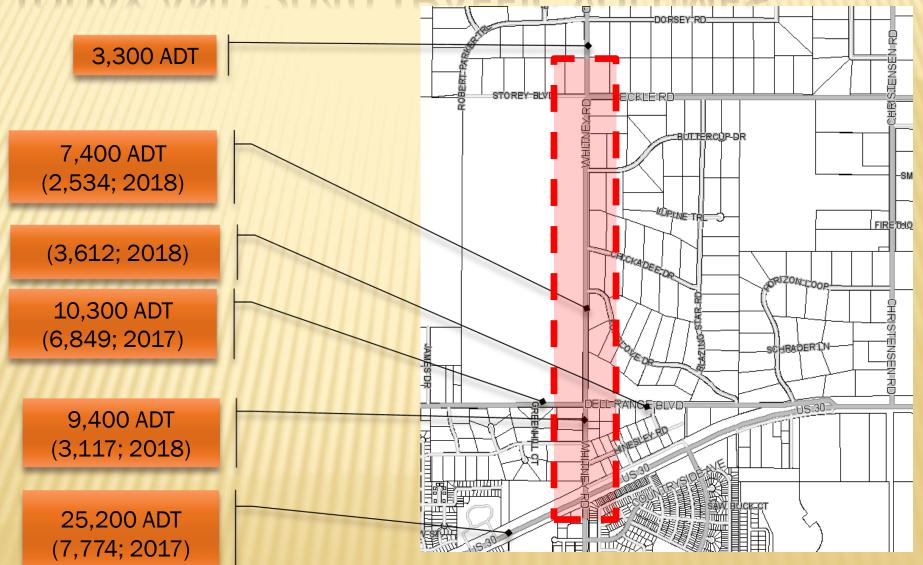
× Primary Goals

- Understand the community and neighborhood vision for the roadway
- Improve roadway and intersection safety and function
- Address drainage and snow drifting



Whitney Road 10% Corridor Plan

TODAY AND 2040 TRAFFIC VOLUMES



CRASH DATA

× Intersection Crash Data (January 2014 to September 2017)

Whitney Road / US 30							
Туре	Number						
Angle	5						
Rear End	3						
Fixed Object	3						
Total	11						
Rate	0.88						

Whitney Road / Dell Range Boulevard									
Туре	Number								
Angle	5								
Rear End	0								
Fixed Object	0								
Total	5								
Rate	0.50								

Whitney Road / Beckle Road											
Туре	Number										
Angle	0										
Rear End	1										
Fixed Object	0										
Total	1										
Rate	0.33										

Crash rates are expressed in crashes per million entering vehicles.

Severity

Property Damage	9	Property Damage	3		Property Damage	1
Injury	2	Injury	1		Injury	0
Fatality	0	Fatality	1		Fatality	0
Total	11	Total	5		Total	1

Failure to Yield ROW	5
Following too Closely	2
Speeding	1
Drove too Fast for Conditions	3
Total	11

Cause

Failure to Yield ROW	5
Following too Closely	0
Speeding	0
Drove too Fast for Conditions	0
Total	5

Failure to Yield ROW	0
Following too Closely	1
Speeding	0
Drove too Fast for Conditions	0
Total	1

WHERE WE HAVE BEEN AND WHAT TO EXPECT?

September 21 City Planning Commission Public Hearing

- September 24
 County Planning
 Commission Public Hearing
- September 28 Introduced to City Governing Body
- October 6
 City Public Service
 Committee
- October 6 County Commission Meeting
- × October 12

X

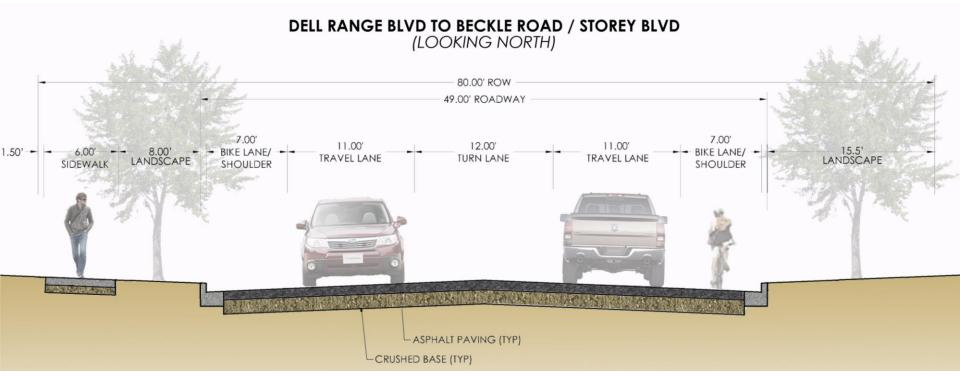
- × City Final Governing Body
- × October tbd
 - MPO Policy Committee Final Special Meeting

Public Outreach Matrix

Activity	Date(s)
Steering Committee (2)	5.09.2017
	10.19.2017
	2.13.2019
Public Open House (2)	11.08.2017
	6.28.2018
Individual One-on-one Meetings (12)	5.07.2018
	8.08.2018 & 8.09.2018
	10.30.2018 & 10.31.2018
	11.13.2018 & 11.16.2018
	1.15.2019
	3.11.2019 & 3.12.2019
	4.23.2019
	5.02.2019
Utility Meetings: Suncor Energy USA Pipeline	5.09.2017
Plains All American Pipeline	6.23.2018
MPO Technical Advisory Committee (TAC) (6)	9.12.2018
· · · · · ·	11.14.2018
	3.13.2019
	5.15.2019
	8.15.2019
MPO Citizen's Advisory Committee (CAC) (3)	9.12.2018
	5.15.2019
	8.15.2019
Planning Commissions	0.13.2013
City of Cheyenne	12.12.2018
	7.15.2019
Laramia County	
Laramie County	12.19.2018
Course las Balias (2)	7.11.2019
Governing Bodies (2)	700
City Council	TBD
County Commissioners	TBD

RECOMMENDED TYPICAL SECTIONS

Dell Range Blvd. to Beckle Road (Looking North) + Urban 3 – Lane Roadway Typical Section (Special)

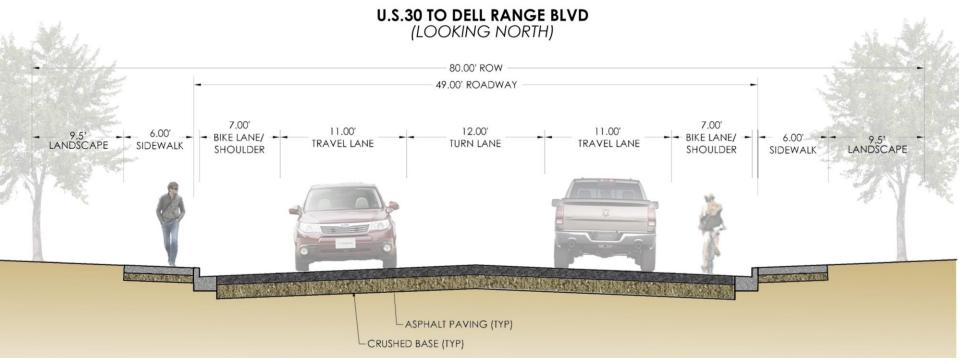


Whitney Road Corridor Plan

RECOMMENDED TYPICAL SECTIONS

× U.S. 30 to Dell Range Blvd.

+ Urban 3 – Lane Roadway Typical Section

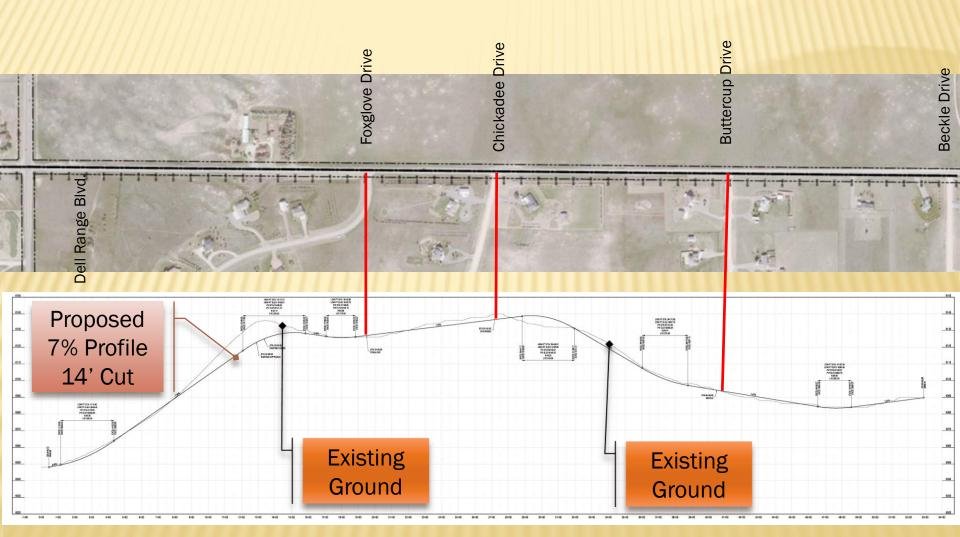


WHITNEY RANCH REIMAGINED





WHITNEY RANCH



GENERAL CORRIDOR RECOMMENDATIONS

Short Term Plan Implementation

Action / Goal		Specific Tasks	Roles & Responsibilities	Time Frame					
	1	Install larger Stop Signs (30" x 30" to 36 x 36 or 48 x 48)							
Interim Safety	2	Install Stop Bars on Whitney Road at Dell Range Blvd.	Laramie County	Now					
Improvements Whitney Road at Dell Range Blvd.	3	Install Stop Bars on Dell Range Blvd.	Laramie County	Now					
	4	Install solar powered Flashing Beacon on Stop Signs at Dell Range Blvd.	Laramie County	Near					
	5	Install Intersection Down Lighting on Existing Power Poles at Dell Range Blvd.	Laramie County/ City of Cheyenne	Near					
	1	Install larger Stop Signs (30" x 30" to 36 x 36 or 48 x 48)	WYDOT	Complete					
Interim Safety	2	Install Stop Bar pavement markings on Whitney Road	WYDOT/ City of Cheyenne	Complete					
Improvements Whitney Road at U.S. 30	3	Install Flashing Beacon for Stop Control and Warning	WYDOT	Complete					
	4	Remove pedestrian refuge median for improved stacking	City of Cheyenne	Complete					
	5	Widen EB to SB auxiliary turn to improve visibility and remove "ghosting" effect	WYDOT	Complete					
	6	Extend center pavement markings on the north leg of the intersection at U.S. 30	Laramie County WYDOT	Now					
	7	Relocate pedestrian greenway crossing until intersection is reconstructed	City of Cheyenne	Mid					

GENERAL CORRIDOR RECOMMENDATIONS

Long Term Plan Implementation

Action / Goal		Specific Tasks	Roles & Responsibilities	Time Frame
	1	Implement Construction Phased Strategies along the Corridor	Laramie County City of Cheyenne	Mid to Long
	2	Install Uniform Roadway and Pedestrian Lighting	Laramie County City of Cheyenne	Long
	3	Investigate Possible Posted Speed Reduction a. U.S. 30 East West of Whitney (Pershing to Christensen Road) from 55 mph to 45 mph b. Whitney Road from Storey Blvd. from 45 mph to 30 mph	Laramie County WYDOT	Mid
	4	Implement wet and dry utility priority projects as funding resources become available or development becomes the catalyst.	City of Cheyenne BOPU	Mid
	5	Develop/ Create additional egress/ access routes north of Dell Range (i.e. Storey Blvd. West, Four Mile, Riding Club)	Laramie County/ City of Cheyenne	Mid to Long
	6	Reserve and/ or purchase right-of- way as development occurs along the undeveloped corridor.	Laramie County/ City of Cheyenne	Near, Mid, Long
	7	Explore opportunities, as area develops, to provide roadway storm water detention / retention features / facilities.	Laramie County/ City of Cheyenne	Near, Mid, and Long
	8	Explore public/ private partnerships to implement	Laramie County/ City of Cheyenne	Near, Mid, and Long

WHITNEY ROAD AT DELL RANGE BLVD.



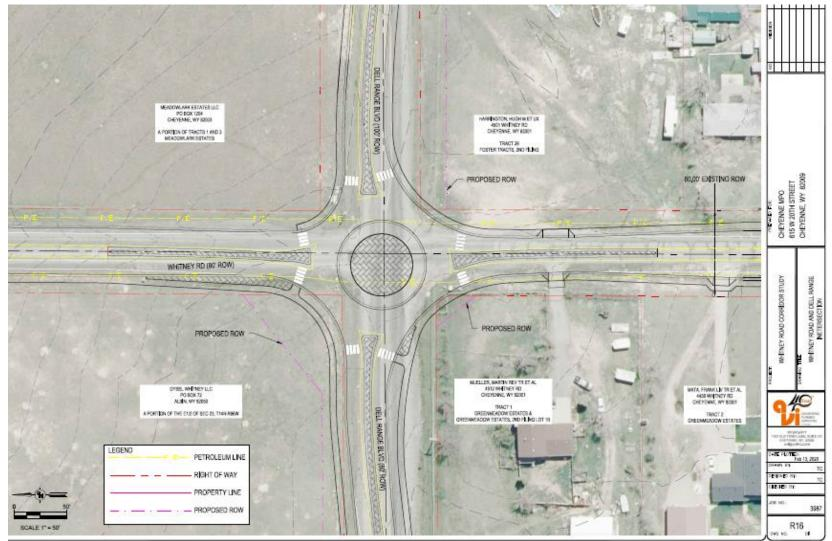


- × Alternative 1
 - + Standard Signalized Intersection

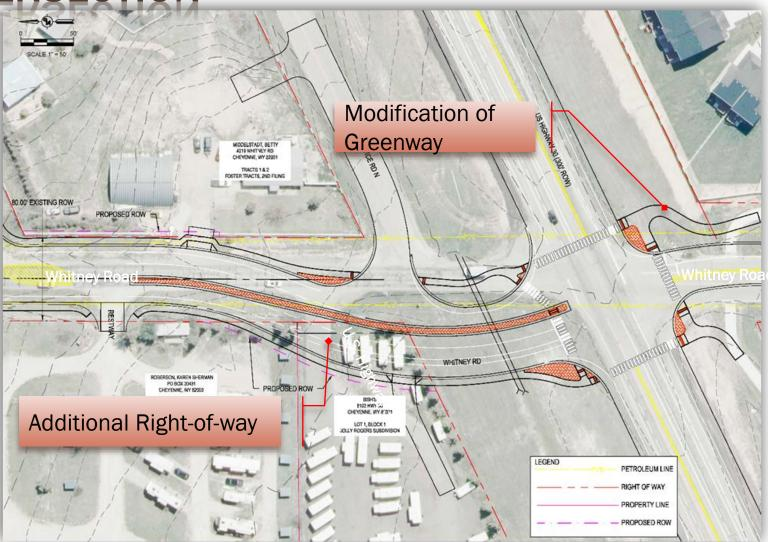
Alternative 2+ Single Lane RAB

Whitney Road Corridor Plan

DELL RANGE BLVD. RECOMMENDED ALTERNATIVE



RECOMMENDED ALTERNATIVE – REALIGN INTERSECTION



ESTIMATED COSTS

Description of Area		Estimated Costs										
		nstruction	R	light-of-way	En	gineering	Соі	ntingency		Total	Fo	r Estimate
Whitney Road at Dell Range Blvd. Intersection (RAB)	\$	1,010,036	\$	47,853	\$	101,004	\$	151,505	\$	1,310,398	\$	1,320,000
Dell Range Blvd. to U.S. 30	\$	1,245,878	\$	108,070	\$	124,588	\$	249,176	\$	1,727,712	\$	1,730,000
Sub-total Phase I	\$	2,255,913	\$	155,924	\$	225,592	\$	400,681	\$	3,038,110	\$	3,050,000
Storey Blvd. to Dell Range Blvd.	\$	244,625	\$	-	\$	3,190,000	\$	244,625	\$	3,679,250	\$	3,680,000
Whitney Road Totals									\$6	,730,000.00		

FINAL THOUGHTS

- Collaborative effort with input of over 250+ people including professionals, users, property owners, business owners, and other stakeholders
- Provides recommendations that attempt to balance the needs of <u>all</u> the users of roadway
- Provides a vision and framework for the corridor for year 2040 and is not a construction document
- Purpose of the plan is to be guide document for short- and long-term development of the area. The final plan is dynamic and should be updated to reflect future changes not seen at this time.
- × And.....

